

Bracken Link Road Scheme

Part 8 Drawings July 2017

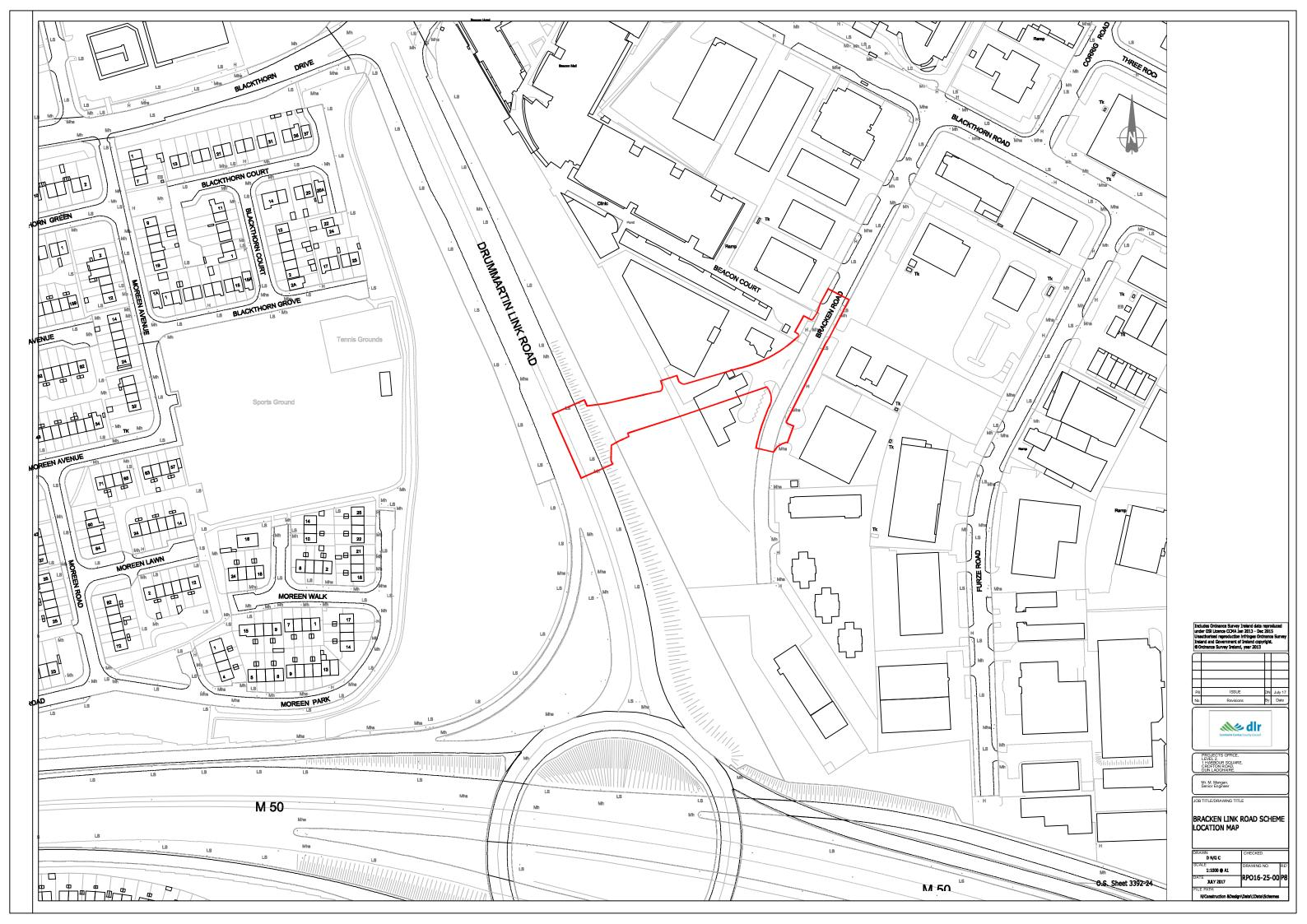
Infrastructure and Climate Change Department An Rannóg Bonneagair agus Athraithe Aeráide

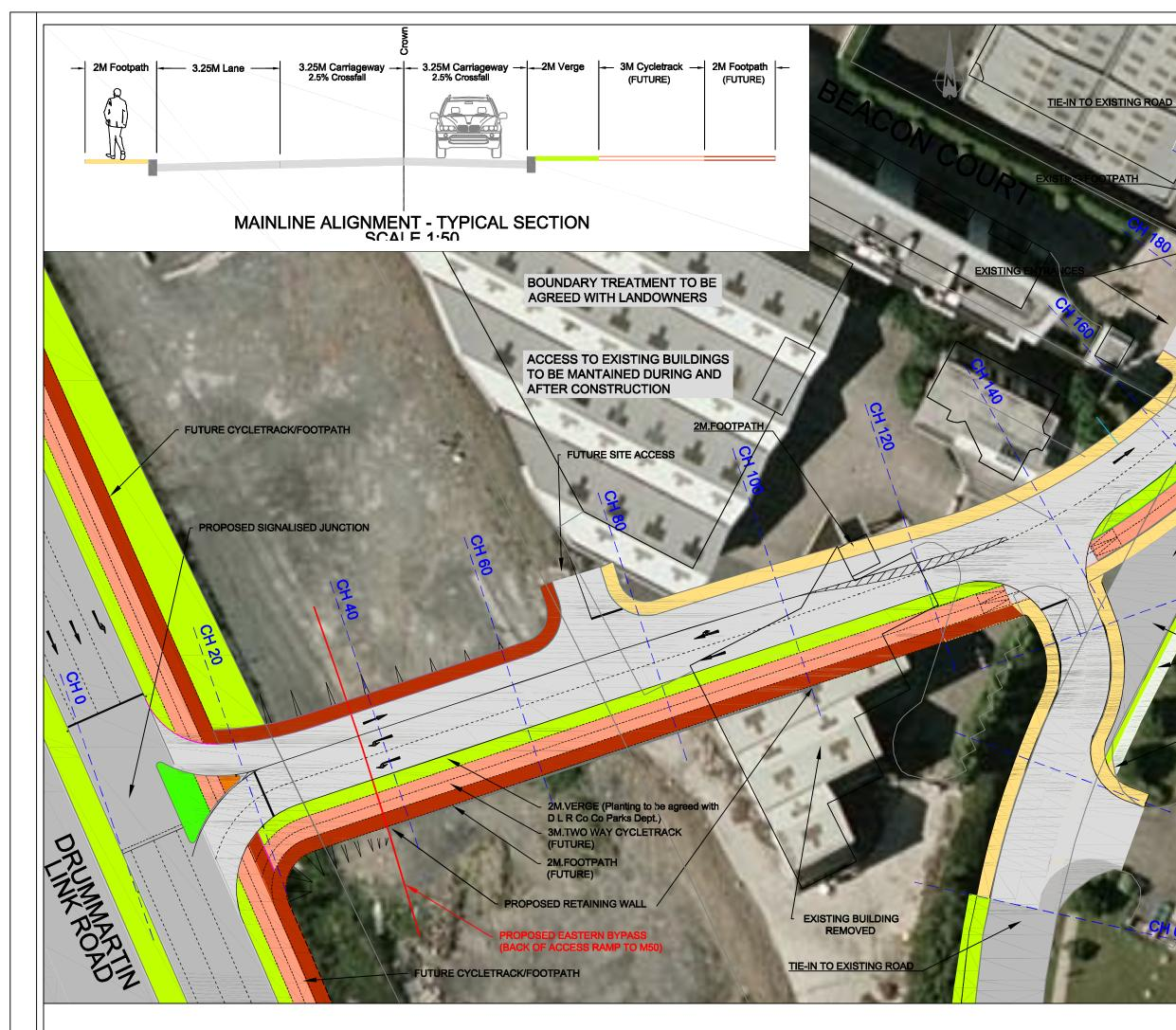


Mr M. Mangan. Senior Engineer

INDEX

- RPO 16-25-00 LOCATION MAP
- RPO 16-25-01 LAYOUT PLAN ORTHO (future option)
- RPO 16-25-01 LAYOUT PLAN (future option)
- RPO 16-25-02 LAYOUT PLAN ORTHO
- RPO 16-25-02 LAYOUT PLAN
- RPO 16-25-05 VERTICAL ALIGNMENT & TYPICAL SECTIONS.
- RPO 16-25-06 DRAINAGE PLAN
- MDW0774QG0006D01 HYDRAULIC ASSESSMENT





POSSIBLE ATTENUATION POND AREA.

EXISTING ROAD

TIE-IN TO EXISTING FOOTPATH

EGEND

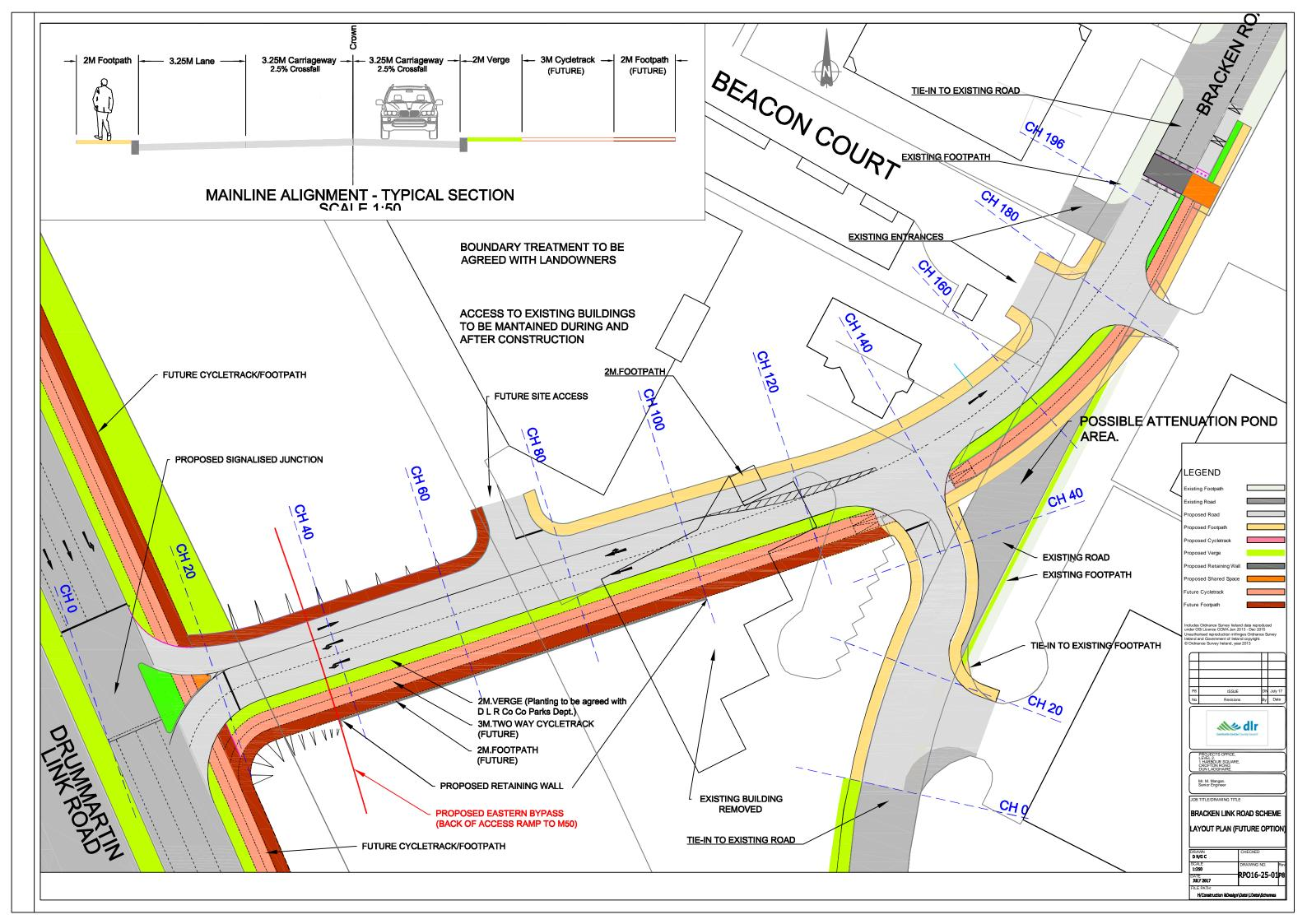
BRACKENRO

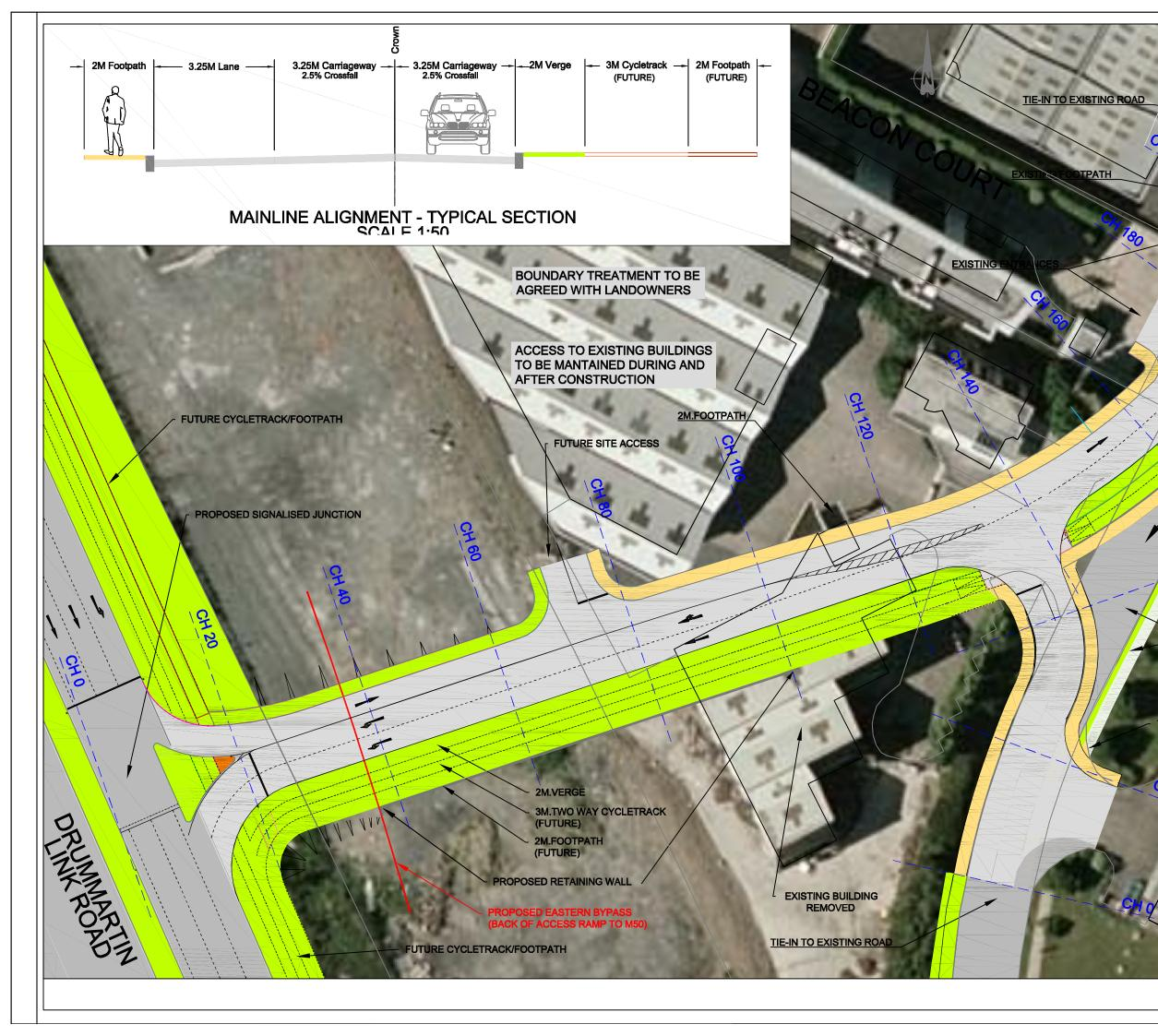
Existing Footpath Existing Road Proposed Road Proposed Footpath Proposed Cycletrack Proposed Verge Proposed Retaining Wal Proposed Shared Space Future Cycletrack Future Footpath

ncludes Ordnance Survey Ireland data reproduced Inder OSi Licence CCMA Jan 2013 - Dec 2015 Jnauthorised reproduction infringes Ordnance Survey reland and Government of Ireland copyright.

-			_		_			
P8	ISSUE		DN	July 17	1			
No	Revision	IS	Ву	Date	J			
	Central transfer County							
	PROJECTS OFFICE, LEVEL 2, 1 HARBOUR SOLIARE, CROFTON ROAD, DUN LAOGHAIRE.							
	Mr. M. Mangan. Senior Engineer							
JOB	TITLE/DRAWING TITL	E			٦			
BF	BRACKEN LINK ROAD SCHEME							
	LAYOUT PLAN (FUTURE OPTION) (ORTHO)							
	. ,							
	I/G C	CHECKED						
SC/	11.E 50	DRAWING N	Ю.	R	ev			
		L						
DAT	E 17 2017	RP016-1	25	-01P	8			
SC/	WN I/GC	CHECKED	10.	R	e			

FILE PATH: H/Construction &Design\Data\1Data\Schemes





POSSIBLE ATTENUATION POND AREA.

EXISTING ROAD EXISTING FOOTPATH

TIE-IN TO EXISTING FOOTPATH

EGEND

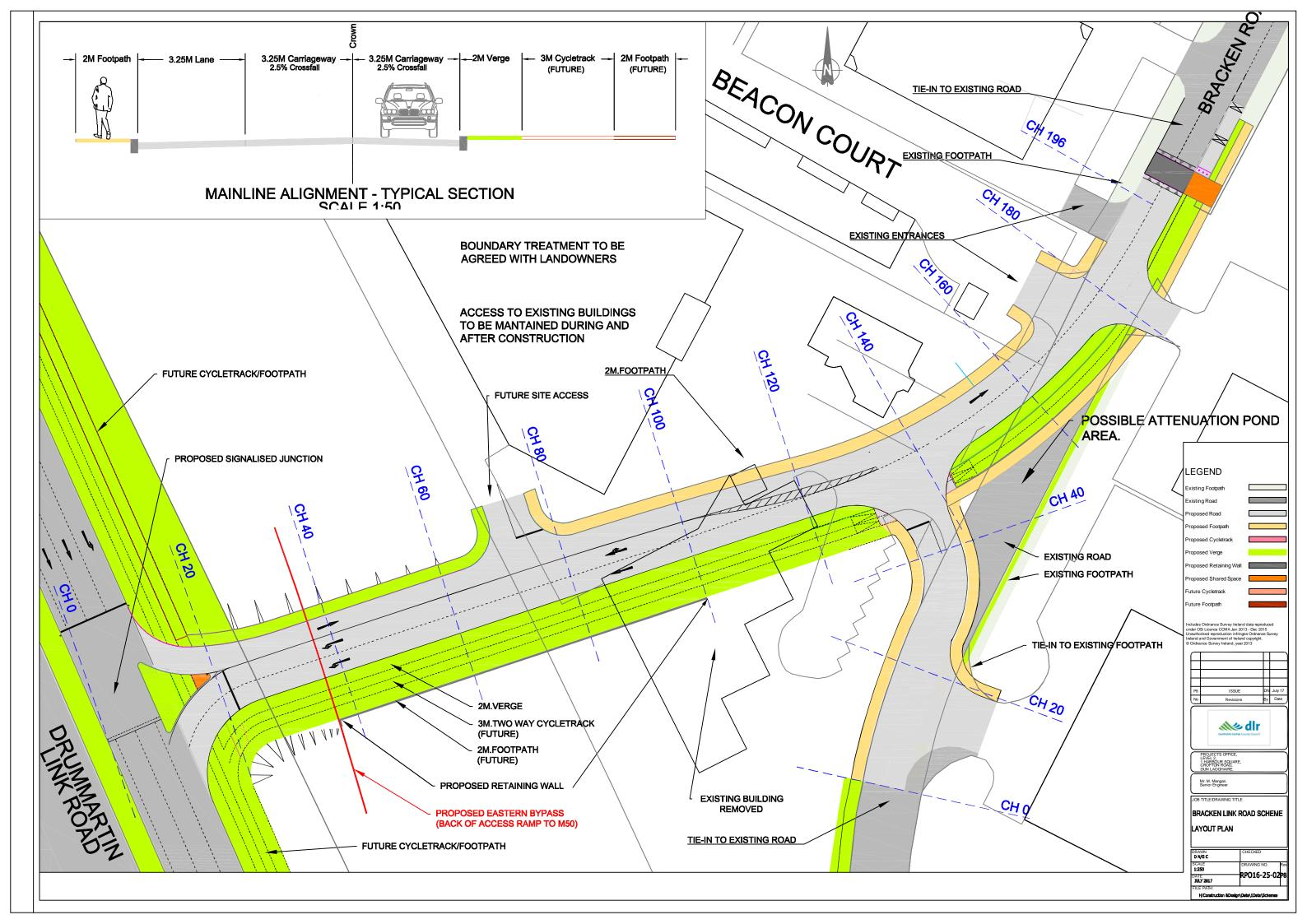
BRACKENAD

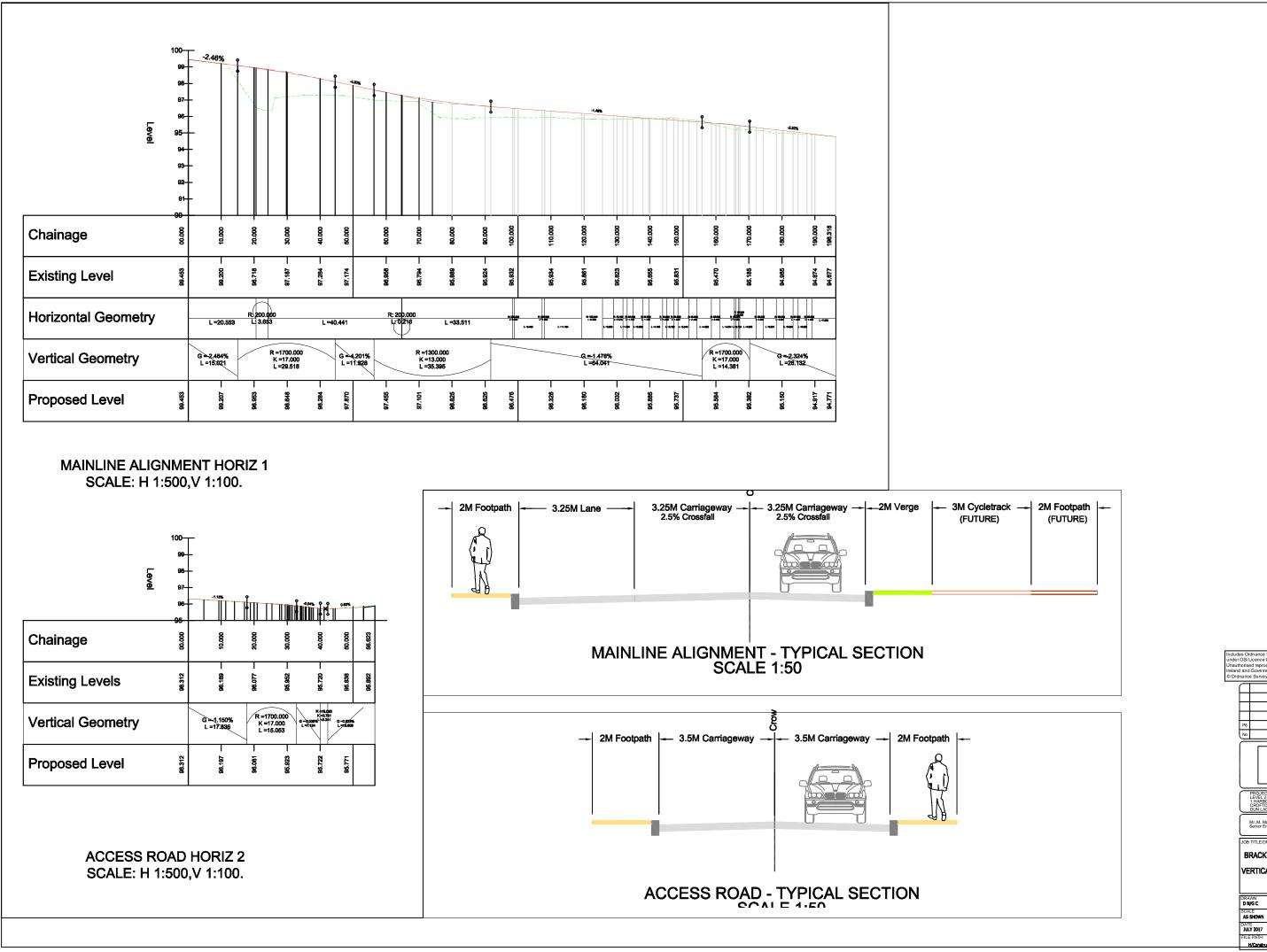
Existing Footpath Existing Road Proposed Road Proposed Footpath Proposed Cycletrack Proposed Verge Proposed Retaining Wall Proposed Shared Space Future Cycletrack Future Footpath

Includes Ordnance Survey Ireland data reproduced under OSi Licence CCMA dan 2013 - Dec 2015 Unauthorised reproduction infringes Ordnance Survey Ireland and Government of Ireland copyright. © Ordnance Survey Ireland, year 2013



H/Construction &Design\Data\1Data\Schemes





nder Inaut eland	cludes Ordnance Survey Ireland data reproduced der OSI Licence CCMA Jan 2013 - Dec 2015 nauthorised reproduction infringes Ordnance Survey land and Govermment of Ireland copyright. Ordnance Survey Ireland, year 2013							
	\square			$ \rightarrow$				
	P8	ISSUE	DN Du	July 17 Date				
	≥	Revisions	By	Date				
	PROJECTS OFFICE LEVEL 2. 1 HARBOUR SCUARE. CROFTCA RADO. DUN LAOCHAIRE							
	Mr. M. Mangan. Senior Engineer							
	JOB TITLE DRAWING TITLE BRACKEN LINK ROAD SCHEME VERTICAL & TYPICAL SECTIONS							
	DRA DN	WN CHECKED						
	DAT	SHOWN P 2017 RPO16-		-05P8				
	FILE PATH: H/Construction &Design\Data\1Data\Schemes							

