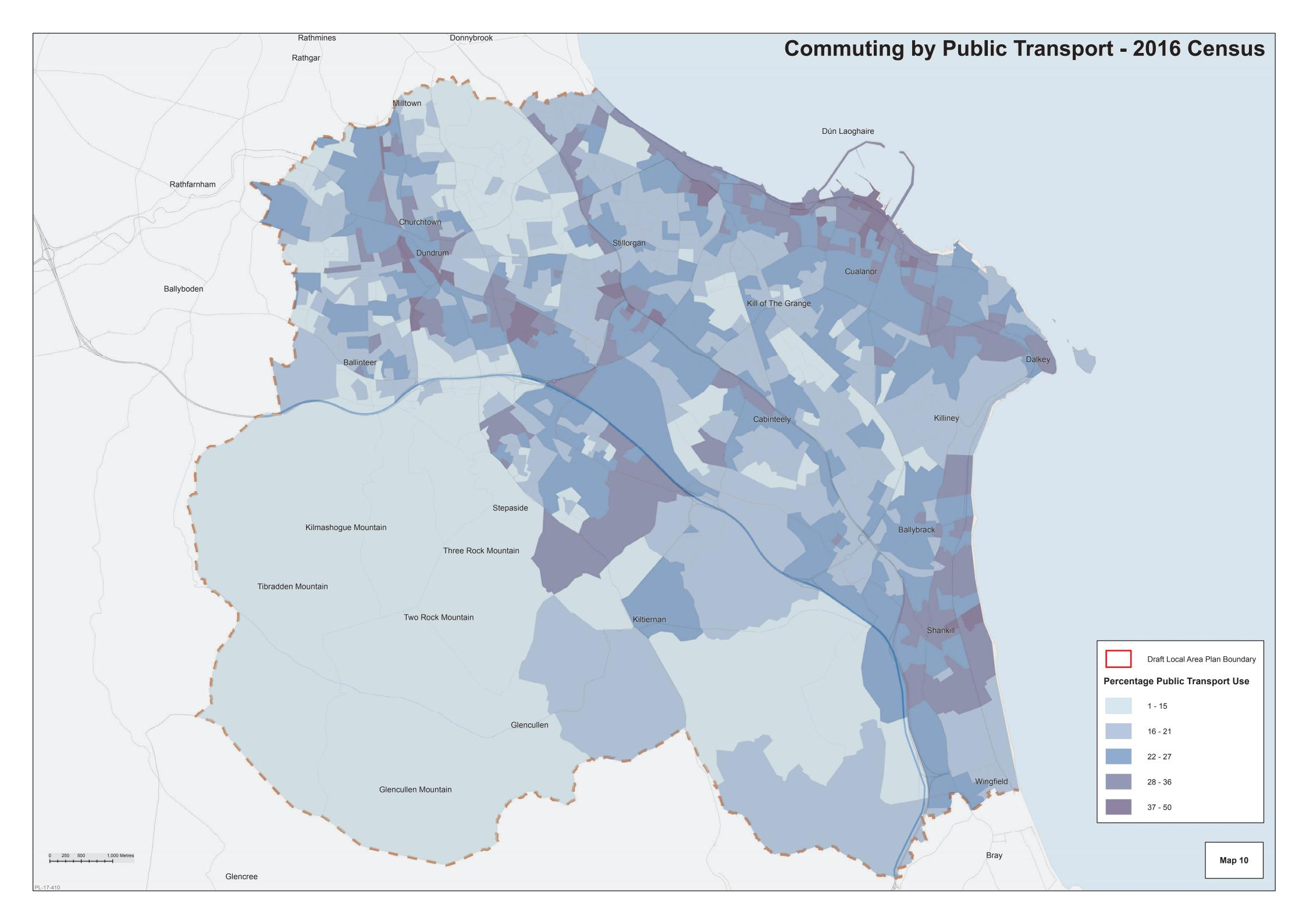


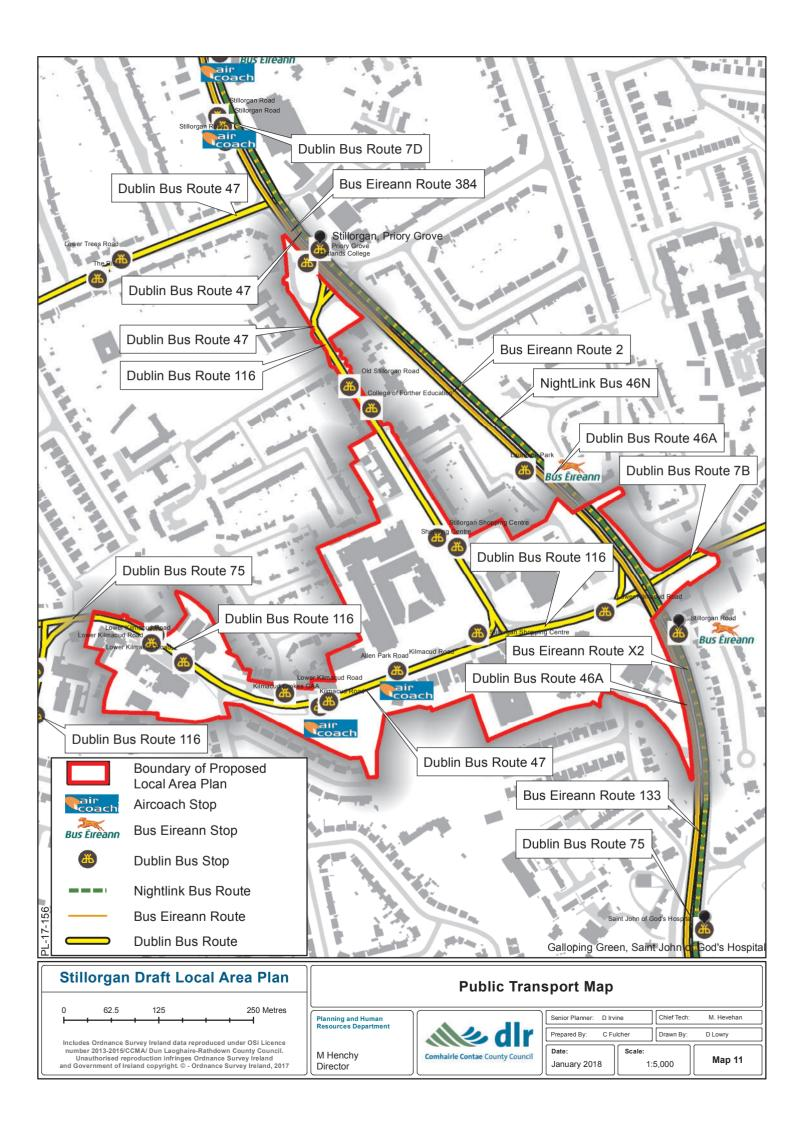
0 750 1,500 3,000 Metres Includes Ordnance Survey Ireland data reproduced under OSI Licence number 2013-2015/CCMMA/ Dun Laoghaire-Rathdown County Council. Unauthorised reproduction infringes Ordnance Survey Ireland and Government of Ireland copyright. © - Ordnance Survey Ireland, 2017

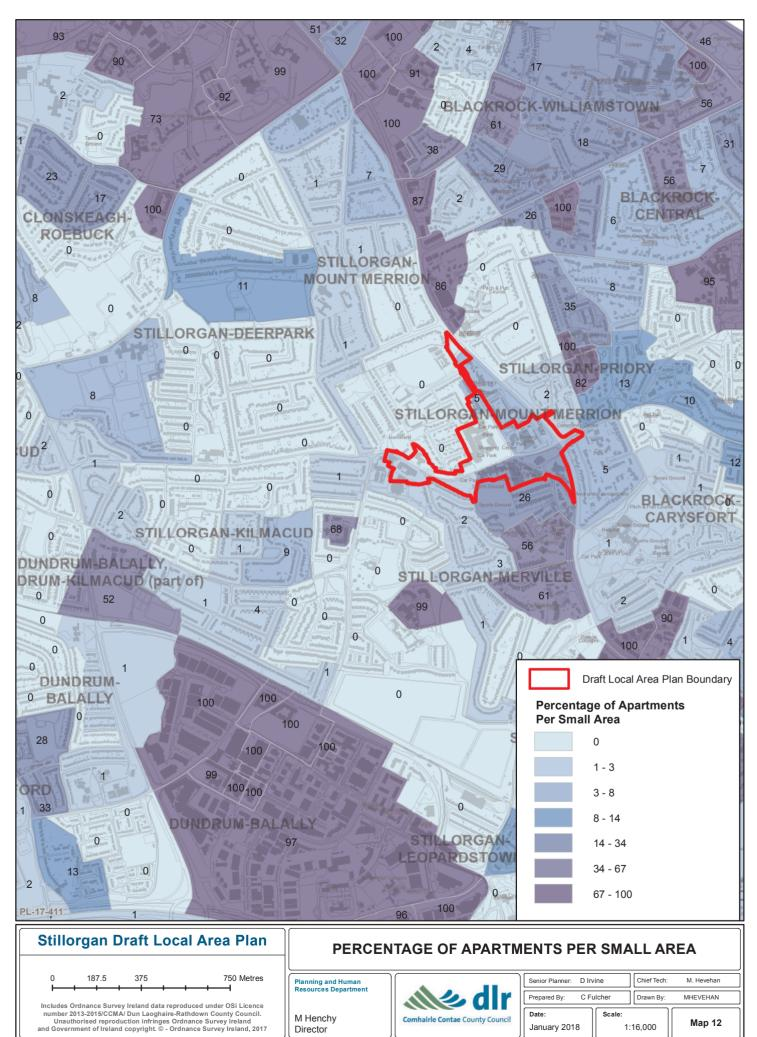
Planning and Human Resources Department

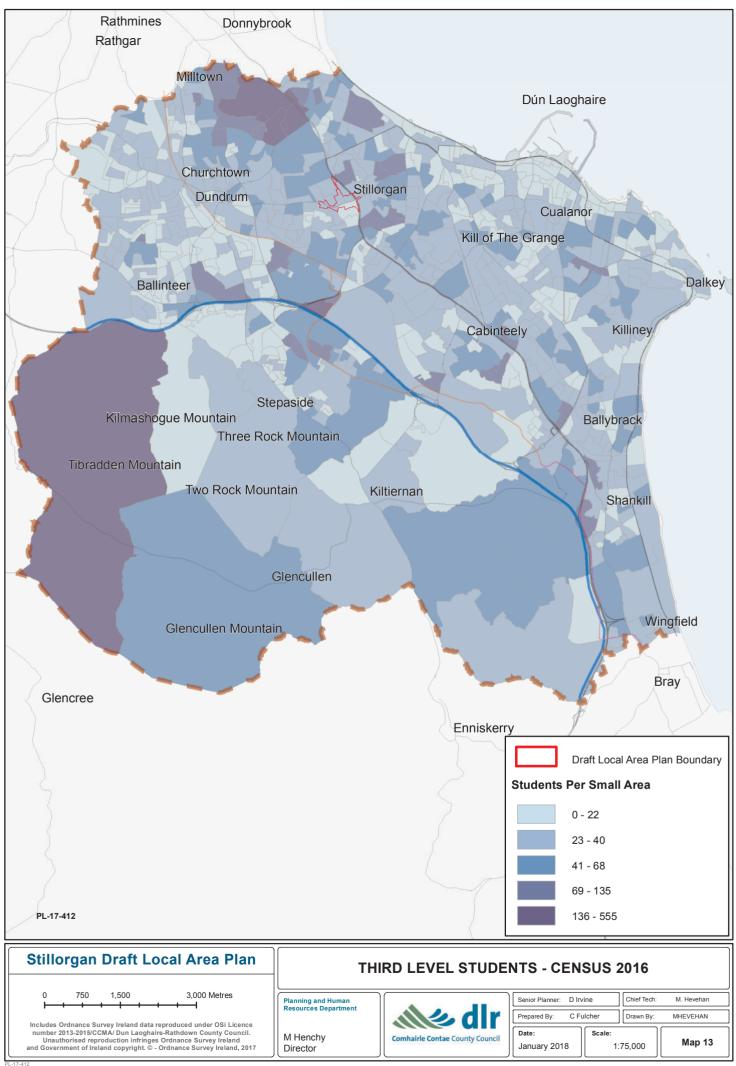


Senior Planner:	D Irvine		Chief Tech:	M. Hevehan
Prepared By:	C Fulcher		Drawn By:	MHEVEHAN
Date:	047	Scale:	80.000	Map 1











250 500 Metres

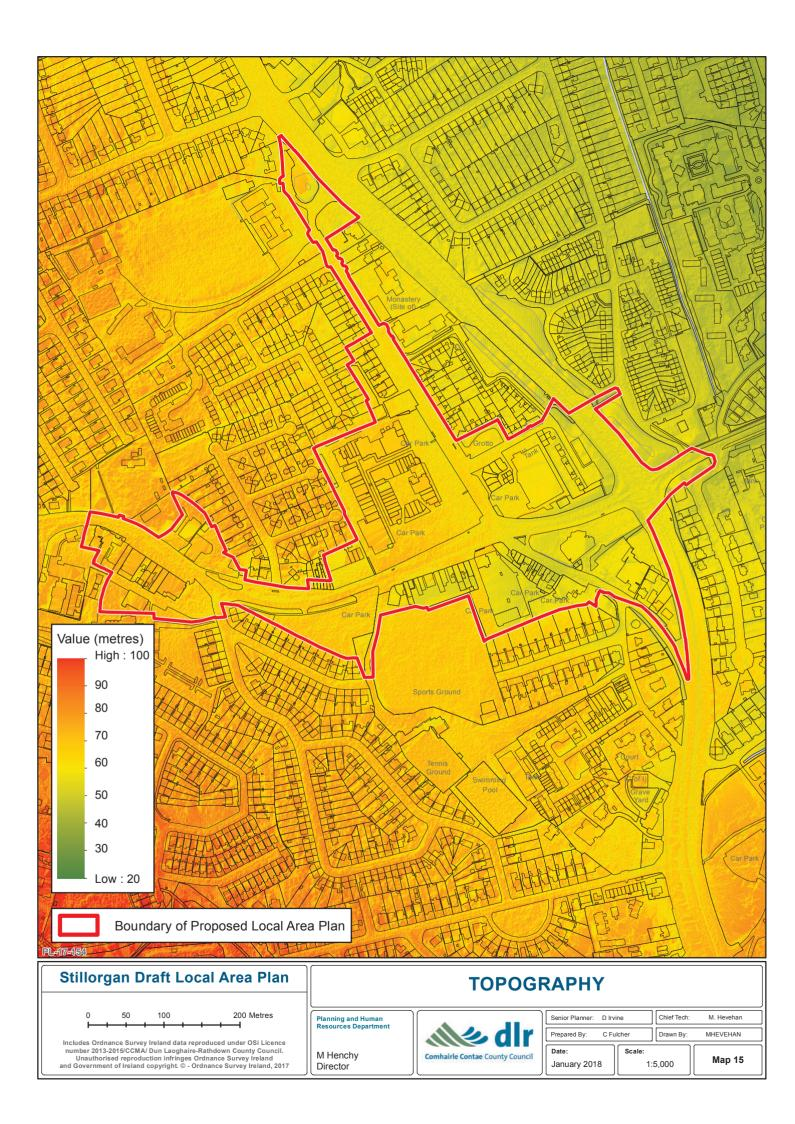
Includes Ordnance Survey Ireland data reproduced under OSi Licence number 2013-2015/CCMA/ Dun Laoghaire-Rathdown County Council. Unauthorised reproduction infringes Ordnance Survey Ireland and Government of Ireland copyright. © - Ordnance Survey Ireland, 2017

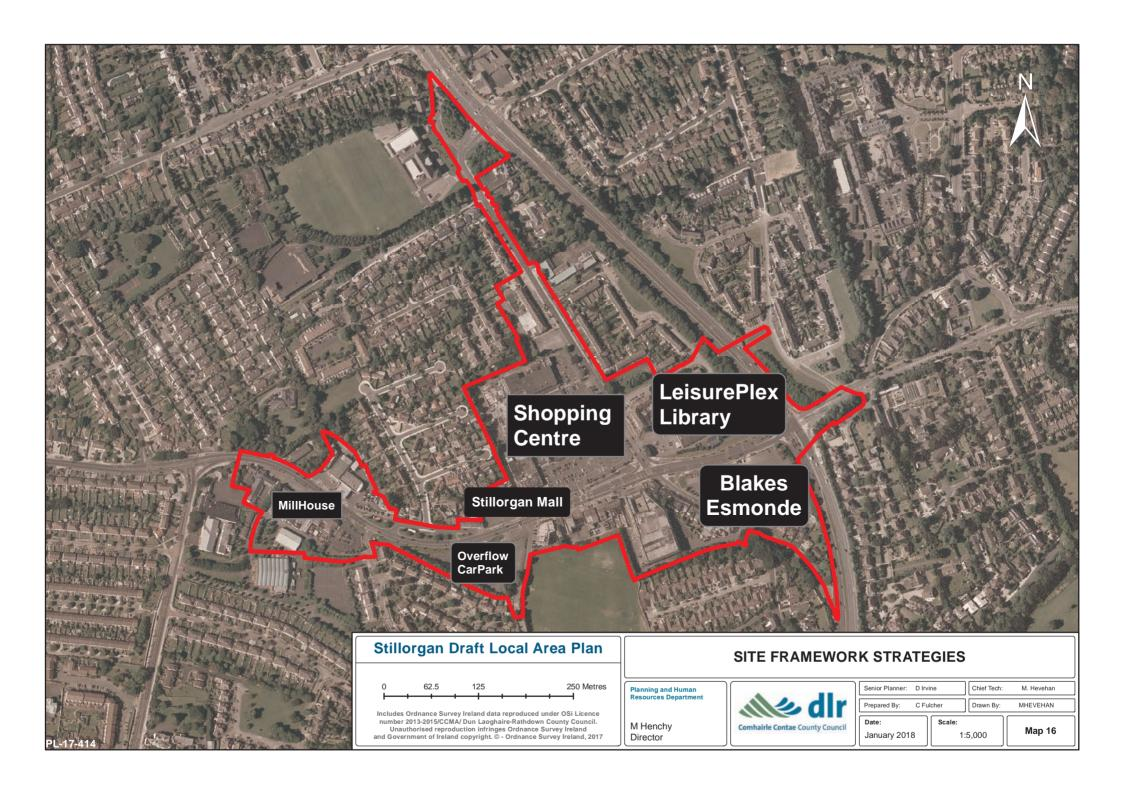
M Henchy Director



Ì	Senior Planner:	D Irvine		Ch
	Prepared By:	C Fulcher	۱	Dra

Date: Map 14 January 2018 1:10,000







100 Metres

Includes Ordnance Survey Ireland data reproduced under OSi Licence number 2013-2015/CCMA/ Dun Laoghaire-Rathdown County Council.
Unauthorised reproduction infringes Ordnance Survey Ireland and Government of Ireland copyright. © - Ordnance Survey Ireland, 2017

STILLORGAN SHOPPING CENTRE

Planning and Human Resources Department



Senior Planner: D Irvi	ine	Chief Tech:	M. Hevehan
Prepared By: C Fulcher		Drawn By:	MHEVEHAN
Date: January 2018	Scale:	2,000	Map 17





Includes Ordnance Survey Ireland data reproduced under OSi Licence number 2013-2015/CCMA/ Dun Laoghaire-Rathdown County Council.
Unauthorised reproduction infringes Ordnance Survey Ireland and Government of Ireland copyright. © - Ordnance Survey Ireland, 2017

LEISUREPLEX, LIBRARY & ENVIRONS

January 2018

Planning and Human Resources Department

M Henchy Director

alle dir
Comhairle Contae County Council

Senior Planner:	D Irvine	Chief Tech:	M. Hevehan
Prepared By:	C Fulcher	Drawn By:	MHEVEHAN
Date:	Scale:		

1:1,250





Includes Ordnance Survey Ireland data reproduced under OSi Licence number 2013-2015/CCMA/ Dun Laoghaire-Rathdown County Council. Unauthorised reproduction infringes Ordnance Survey Ireland and Government of Ireland copyright. © - Ordnance Survey Ireland, 2017

BLAKES/ESMONDE MOTORS

January 2018

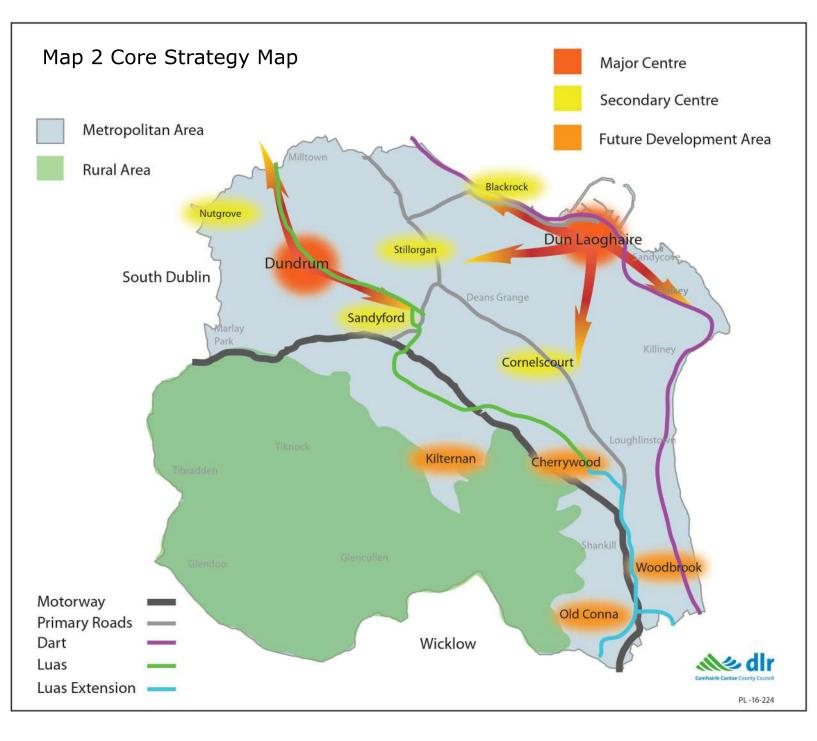
Planning and Human Resources Department

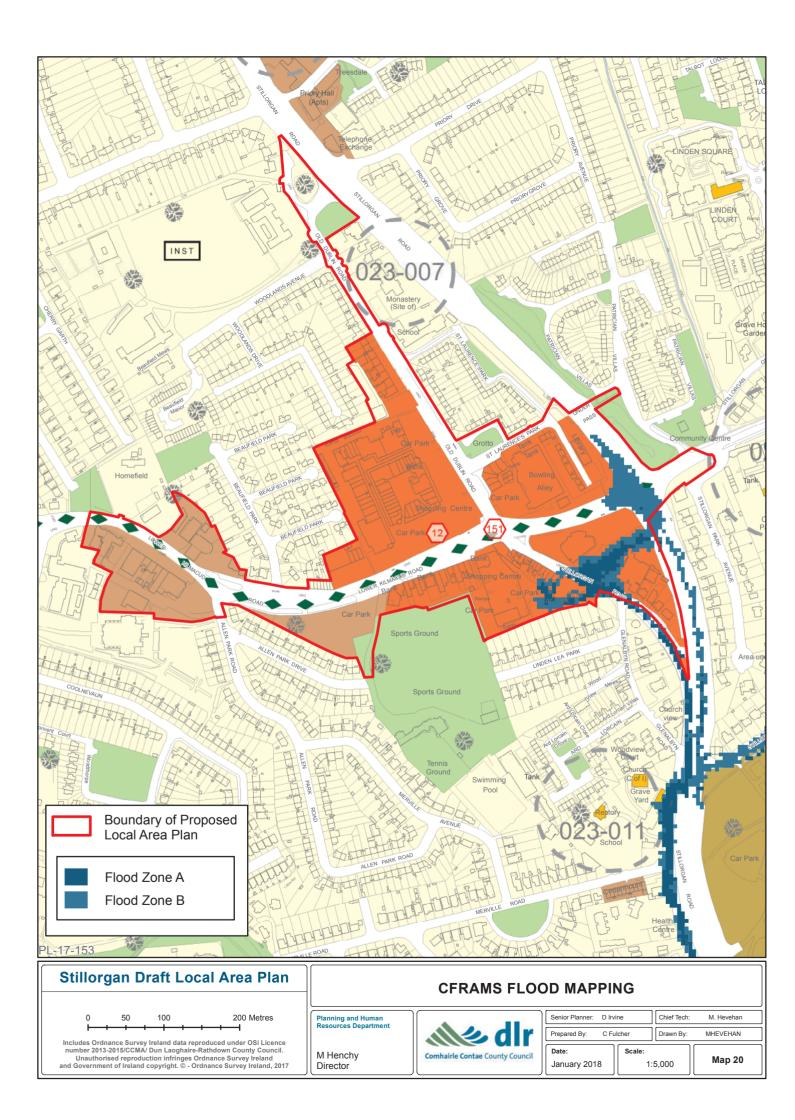
M Henchy Director

₩ dlr
Comhairle Contae County Council

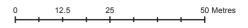
Senior Planner:	D Irvine	Chief Tech:	M. Hevehan
Prepared By: C Fulcher		Drawn By:	MHEVEHAN
Date:	Scale:	1:2 000	Map 19

1:2,000









Includes Ordnance Survey Ireland data reproduced under OSi Licence number 2013-2015/CCMA/ Dun Laoghaire-Rathdown County Council. Unauthorised reproduction infringes Ordnance Survey Ireland and Government of Ireland copyright. © - Ordnance Survey Ireland, 2017

OVERFLOW CARPARK

January 2018

Planning and Organisational Innovation Department

M Henchy Director

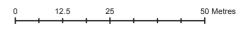
₩ dlr
Comhairle Contae County Council

Senior Planner:	D Irvine	Chief Tech:	M. Hevehan
Prepared By:	C Fulcher	Drawn By:	MHEVEHAN
D-4	Carles		

1:1,000

Map 21





Includes Ordnance Survey Ireland data reproduced under OSi Licence number 2013-2015/CCMA/ Dun Laoghaire-Rathdown County Council. Unauthorised reproduction infringes Ordnance Survey Ireland and Government of Ireland copyright. © - Ordnance Survey Ireland, 2017

MILLHOUSE SITE

January 2018

Planning and Human Resources Department

M Henchy Director

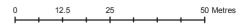


Senior Planner:	D Irvine	Chief Tech:	M. Hevehan
Prepared By:	C Fulcher	Drawn By:	MHEVEHAN
D. / .			

1:1,000

Map 22





Includes Ordnance Survey Ireland data reproduced under OSI Licence number 2013-2015/CCMA/ Dun Laoghaire-Rathdown County Council.
Unauthorised reproduction infringes Ordnance Survey Ireland and Government of Ireland copyright. © - Ordnance Survey Ireland, 2017

STILLORGAN MALL

January 2018

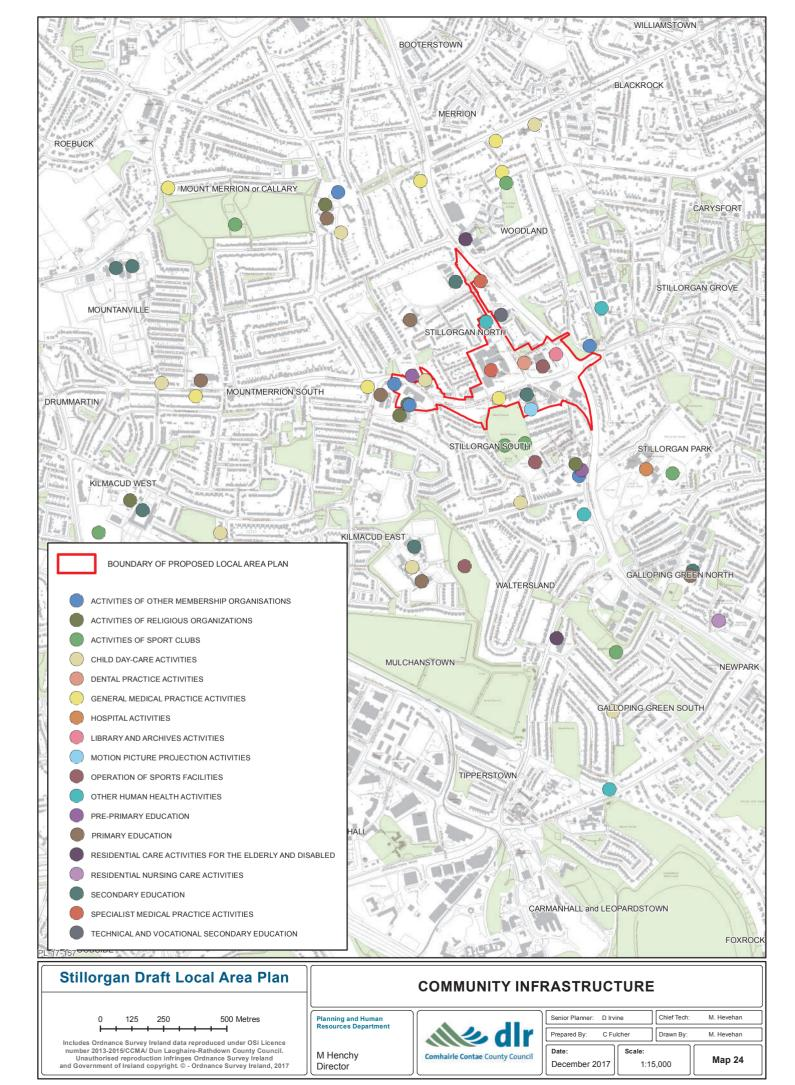
Planning and Human Resources Department

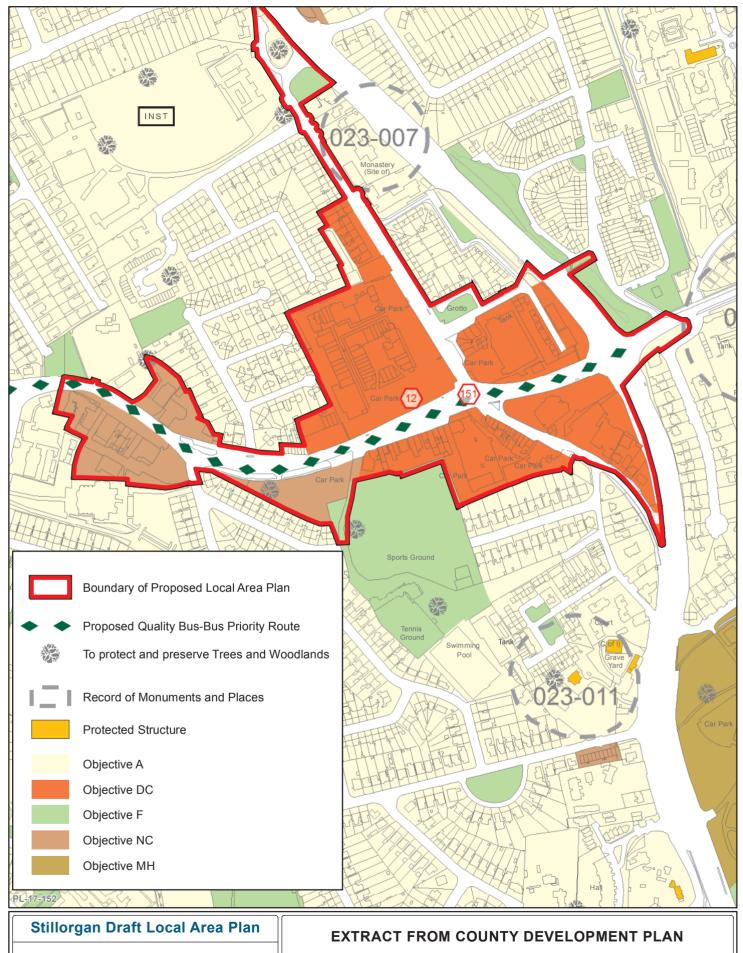
M Henchy Director

Me dir
Comhairle Contae County Council

Senior Planner: Prepared By:			Chief Tech:	M. Hevehan
Date:	C Fulcher Scale:		Diawii By.	
January 201	Ω	1 4	1 000	Map 23

1:1,000





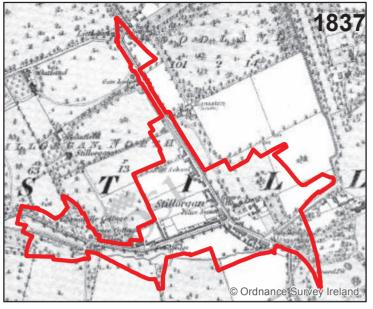
0 50 100 200 Metres

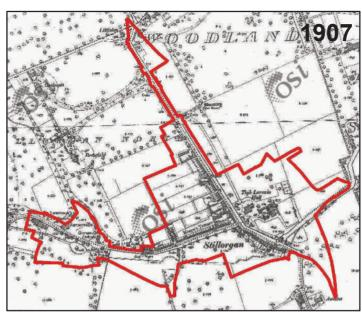
Includes Ordnance Survey Ireland data reproduced under OSi Licence number 2013-2015/CCMA/ Dun Laoghaire-Rathdown County Council. Unauthorised reproduction infringes Ordnance Survey Ireland and Government of Ireland copyright. © - Ordnance Survey Ireland, 2017

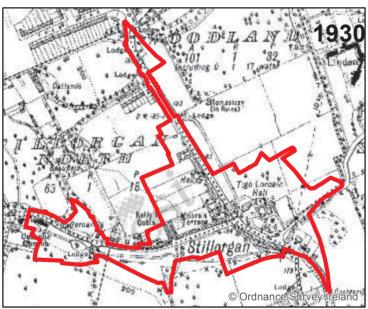
Planning and Human Resources Department



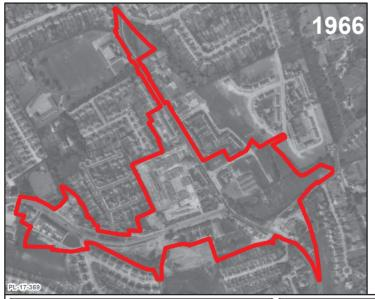
Senior Planner: D Irvine		Chief Tech:	M. Hevehan
Prepared By: C Fulcher		Drawn By:	MHEVEHAN
Date:	Scale:	1.5 000	Map 3














Includes Ordnance Survey Ireland data reproduced under OSi Licence number 2013-2015/CCMA/ Dun Laoghaire-Rathdown County Council.
Unauthorised reproduction infringes Ordnance Survey Ireland and Government of Ireland copyright. © - Ordnance Survey Ireland, 2017

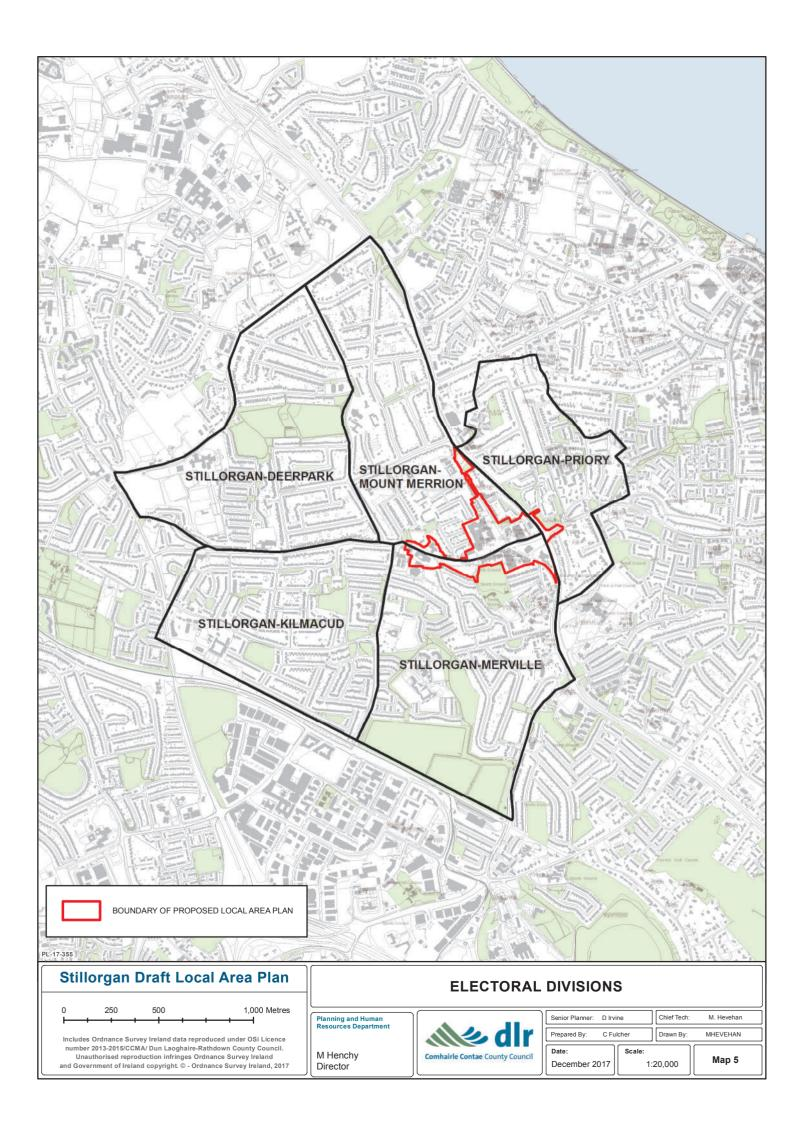
Planning and Human Resources Department

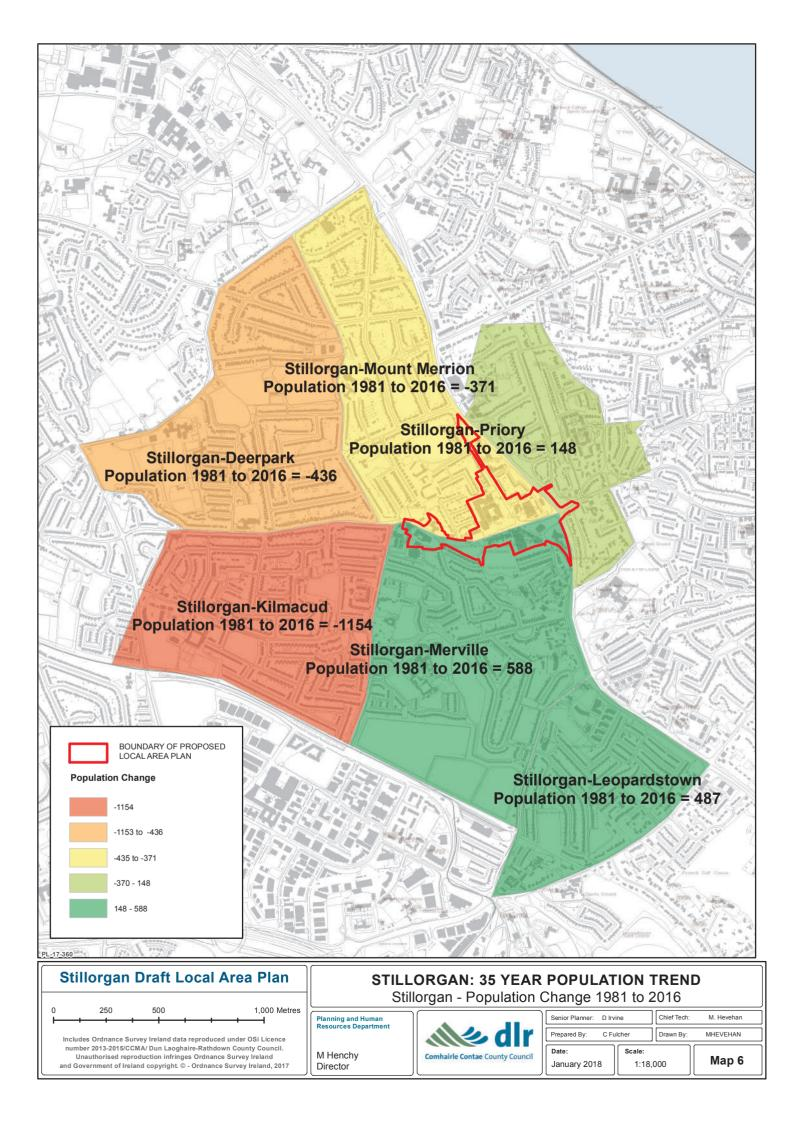
M Henchy Director

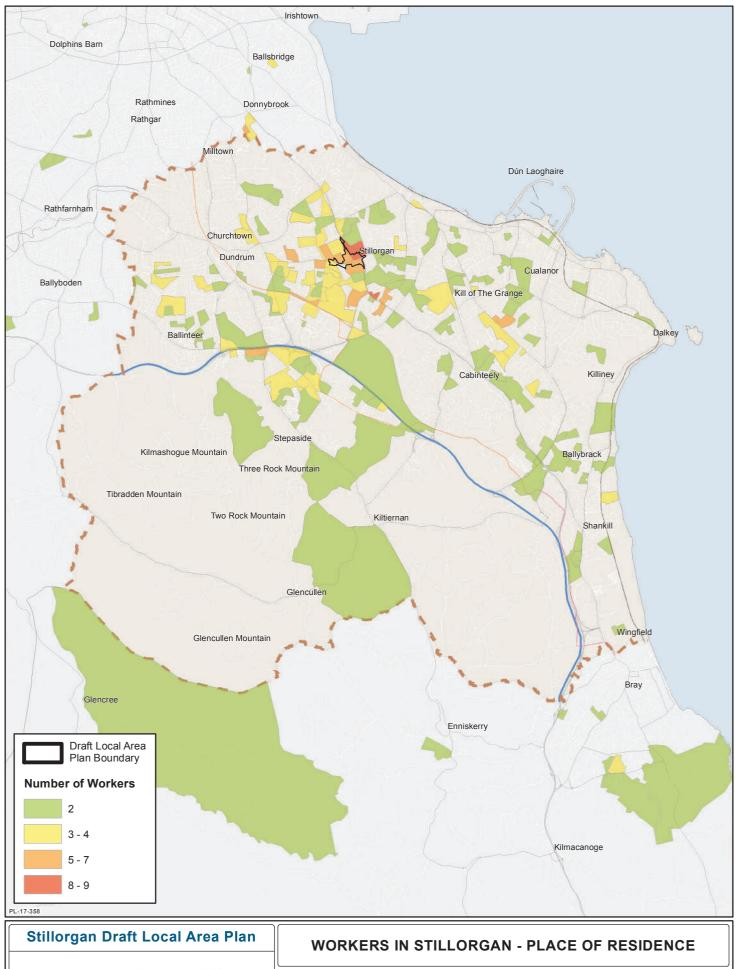


HISTORIC & ORTHOPHOTOGRAPHIC MAPS

Senior Planner: D Irvine		Chief Tech:	M. Hevehan
Prepared By: C Fulcher		Drawn By:	C Fulcher
Date:	Scale:	rs	Map 4





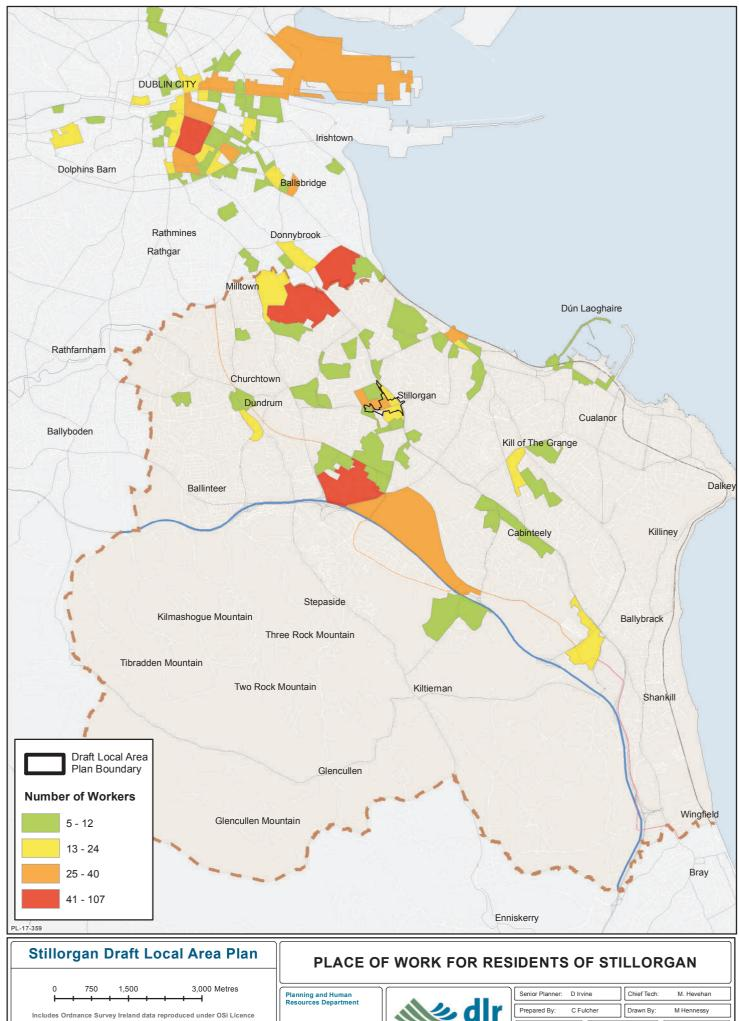


0 750 1,500 3,000 Metres Includes Ordnance Survey Ireland data reproduced under OSi Licence number 2013-2015/CCMA/ Dun Laoghaire-Rathdown County Council. Unauthorised reproduction infringes Ordnance Survey Ireland and Government of Ireland copyright. © - Ordnance Survey Ireland, 2017

Planning and Human Resources Department



Senior Planner:	D Irvine	Chief Tech:	M. Hevehan
Prepared By: C Fulcher		Drawn By:	M Hennessy
Date:	Scale:	ITS	Map 7



number 2013-2015/CCMA/ Dun Laoghaire-Rathdown County Council.

Unauthorised reproduction infringes Ordnance Survey Ireland and Government of Ireland copyright. © - Ordnance Survey Ireland, 2017



Senior Planner: D Irvi	ne	Chief Tech:	M. Hevehan
Prepared By: C Fu	cher	Drawn By:	M Hennessy
Date:	Scale:		
December 2017	NT	s	Map 8

